

BALISCAN360

www.baliscan360.com

OPTIONS

THE COMPANY

Baliscan360 was founded in 2024 by three partners who combined their expertise in web development, real estate, and logistics to create a company **specializing in innovative virtual tours** using Matterport technology. Together, we bring a unique skill set:

- Webmaster: Ensures the technical quality and seamless integration of virtual tours for your business.
- Real Estate Expert: Leverages years of experience to help property owners showcase their spaces optimally.
- Logistician: Manages projects efficiently from scanning to final delivery.

We believe virtual tours are a growing market, especially in Bali, where remote access and international clientele are key assets. Our mission is **to help businesses stand out** by offering immersive experiences that attract and engage clients worldwide.

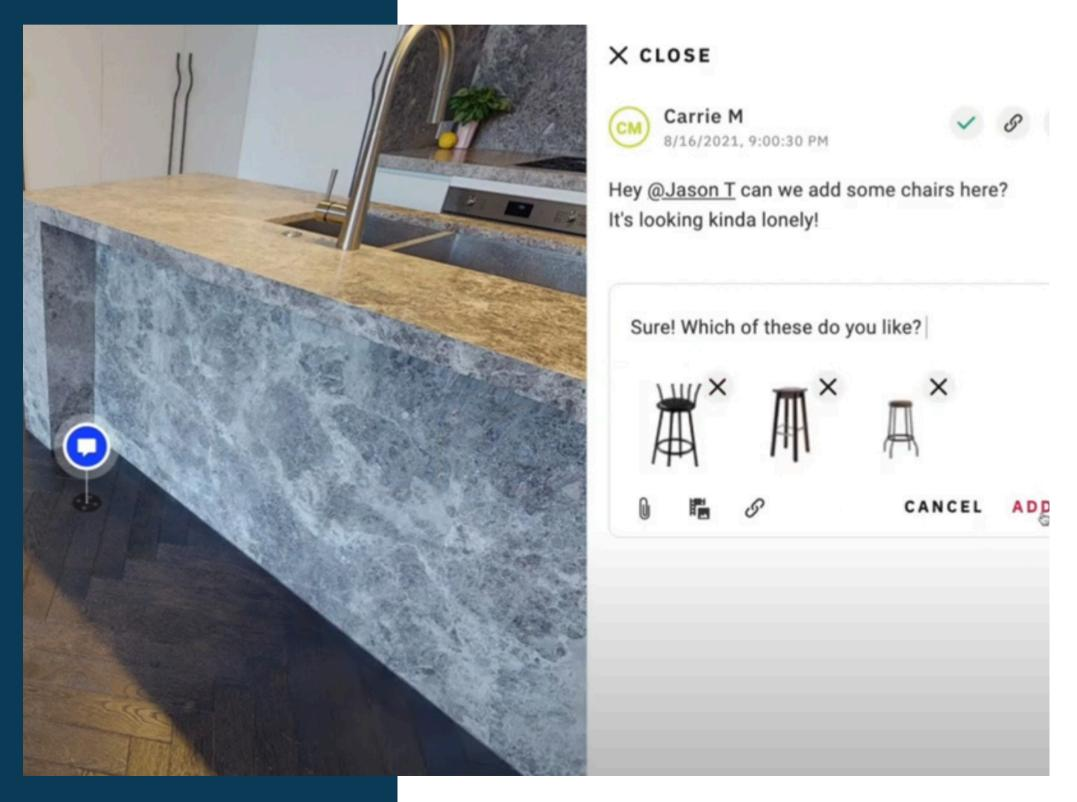


baliscan360.com



NOTE/DISCUSSION WITH CLIENTS

Enhance collaboration with Matterport Notes: annotate, share, and organize tasks directly in 3D spaces.



Matterport Notes turns 3D spaces into collaboration hubs. Add annotations, assign tasks, and share feedback easily. With real-time notifications and file sharing, it's ideal for real estate, construction, and facility management, streamlining teamwork and improving communication effectively.

Price: 16.000.000 IDR / year

You + 8 users/clients included

<u>View an example</u>

SCHEMATIC FLOOR PLAN

Marketing ready floor plans for your Matterport Spaces.



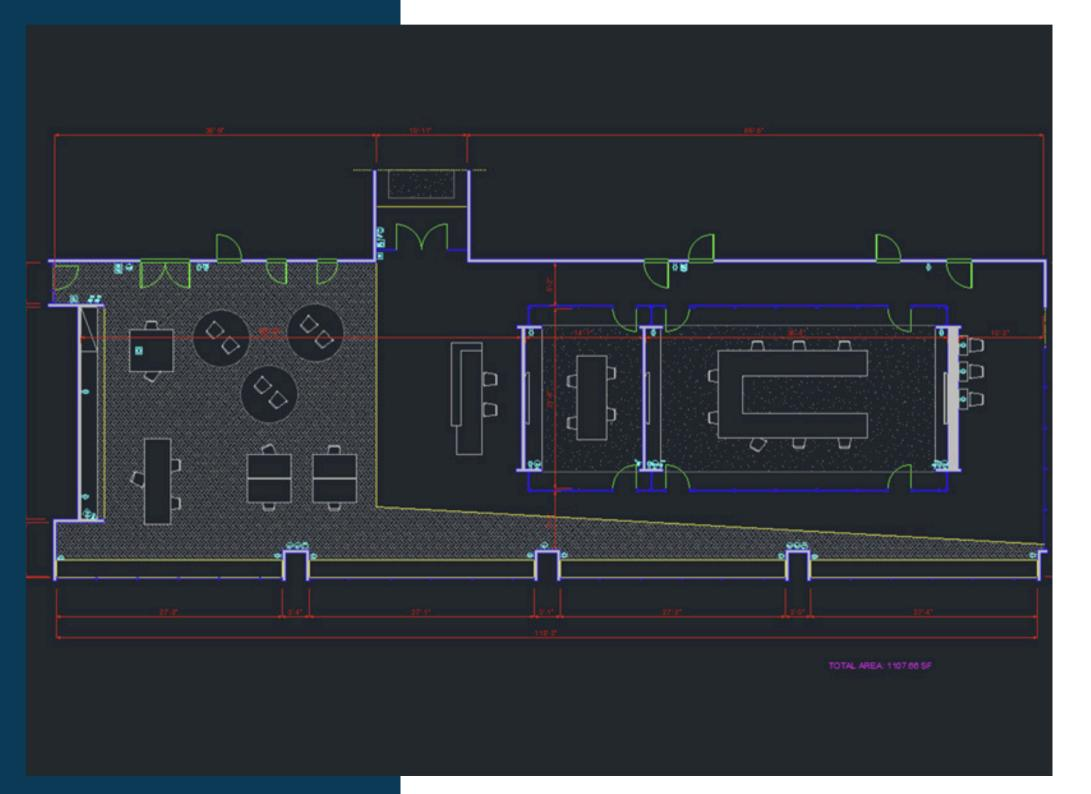
Leave your measuring tape at home and order floor plans that leverage the spatial data captured in your Spaces to produce a 2D schematic that showcases the property.

Price: 500.000 IDR

Download an example

CAD FILE

Harness the power of Matterport scans. Transform your spatial data into a 2D CAD file in .DWG format.



The product options include architecture, covering visible elements such as walls, ceilings, stairs, and windows, and interior furniture, including furniture, appliances, and kitchen components. You can also include electrical elements, such as outlets, switches, and alarms.

Price: from 10.000.000 IDR

Download an example

BIM FILE

Harness the power of Matterport models. Transform your spatial data to a LOD 200 building information model (BIM) in .RVT and .DWG format.




Transform your Matterport data into a LOD 200 BIM in .RVT and .DWG formats. Choose from Architecture, Interior Furniture, or MEP scopes. Specialized options apply to complex spaces like mechanical rooms or data centers.

Price: from 20.000.000 IDR

Download an example

MATTERPAK[™]

The MatterPak™ Bundle is a set of downloadable and exportable assets generated from Matterport 3D data.



For use by architects, construction, development, developers and design professionals. Assets can be imported into a multitude of programs to kick start your design, development or management process.

Price: 2.000.000 IDR

Download an example

E57 FILE

A Matterport .e57 file is a vendor neutral point cloud file that can be imported into most 3D design software.




You can now leverage Matterport Digital Twins in your 3D collaborative workflow as the single source of truth for designing, building and managing projects.

Price: 3.500.000 IDR

Download an example

TRUEPLAN™ FOR XACTIMATE®

TruePlan™ eliminates the need to manually sketch properties, accelerating the estimation process and shortening claims cycles.




A Matterport 3D model along with TruePlan allows you to conduct estimates and submit claims 100% remotely.

Price: 5.000.000 IDR

Download an example

GOOGLE STREET VIEW

Put your business on the map with Matterport's Google Street View integration.



Matterport makes publishing your space easy so your space can reach an even bigger audience. With Matterport and Google Street View anyone can view your store anytime.

Price: FREE

View an example

